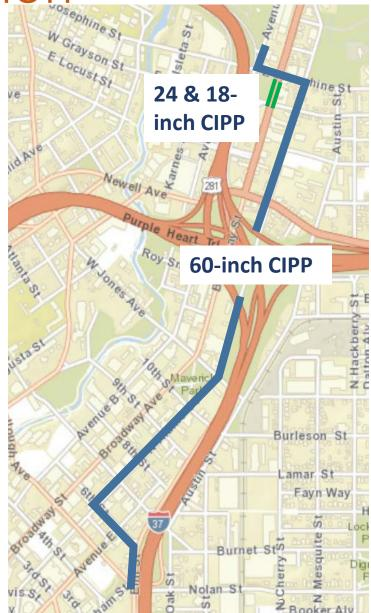
# C\_13 – Broadway Corridor Project Package B

### Pre-Bid Conference SAWS Job 16-4508

May 26, 2017

# Project Description: CIPP Rehabilitation

- Approximately 7,500 linear feet of sewer main rehabilitation of 18-inch, 24-inch, and 60-inch pipe per SAWS Item 901.
- Cleaning and televising to be performed per Items 866 and 868 with Special Provisions.
- Manhole rehabilitation to be completed per Special Specification Item 910.



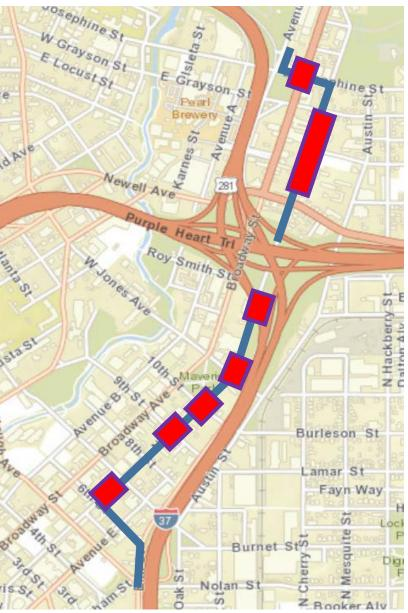
# Project Description: New Sewer Interceptor

- Approximately 6,000 linear feet of new 36inch and 42-inch FRP
- Fiberglass Reinforced Pipe (FRP) by open cut per Technical Specification 33 05 01.08



# Project Description: Tunnel - New Interceptor

- Jack, bore or tunneling pipe per Technical Specifications:
  - 02 40 00-Tunneled Crossings
  - 31 79 13-Microtunneling
  - 31 79 19-Open Face Rotary Wheel TBM Tunneling
  - 31 80 00-Geotechnical Instrumentation



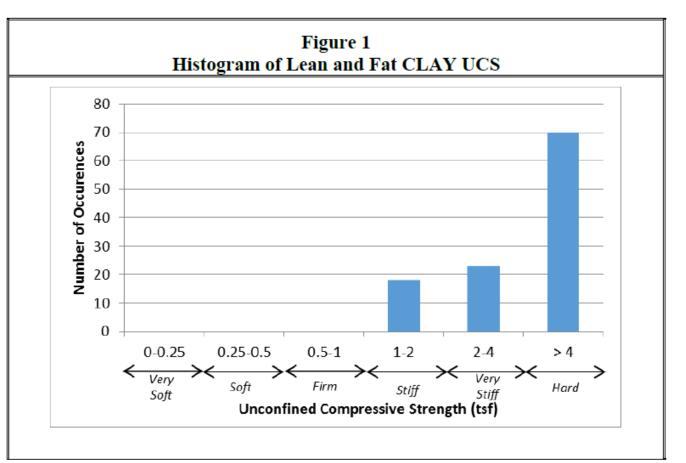
# **Project Description: Tunneling**

E.

#### 3.01 GEOTECHNICAL CONDITIONS

- A. Crossing of E. Jones Avenue: The carrier pipe is the long crossing. The crossing will encounter cemente 25 percent carbonate content). Groundwater will no
- B. Crossing of IH 37 SB Overpass (TXDOT): The car welded steel jacking pipe, per TXDOT requirement a mixture of cemented lean and fat clay (with up to and silty and clayey gravel (GM and GC). The grav springline. Groundwater will be encountered at or t pipe. Soils above and below the jacking pipe will co fat clay (CL and CH).
- C. Parallel encroachment of North Alamo Street: The The crossing will encounter stiff to hard lean and fa Groundwater will be encountered at or below the in
- D. Crossing of Broadway: The carrier pipe will be inst pipe, per TXDOT requirements. The crossing will e and silty gravel with sand (GC and GM) and silty a (SM and SC). Minimum fines content will be 12 pe will be encountered at or below the invert of the jac jacking pipe will consist of firm to hard lean and fa above the jacking pipe will consist of firm to hard l at the west end of the crossing and clayey and silty GM) at the east end of the crossing.

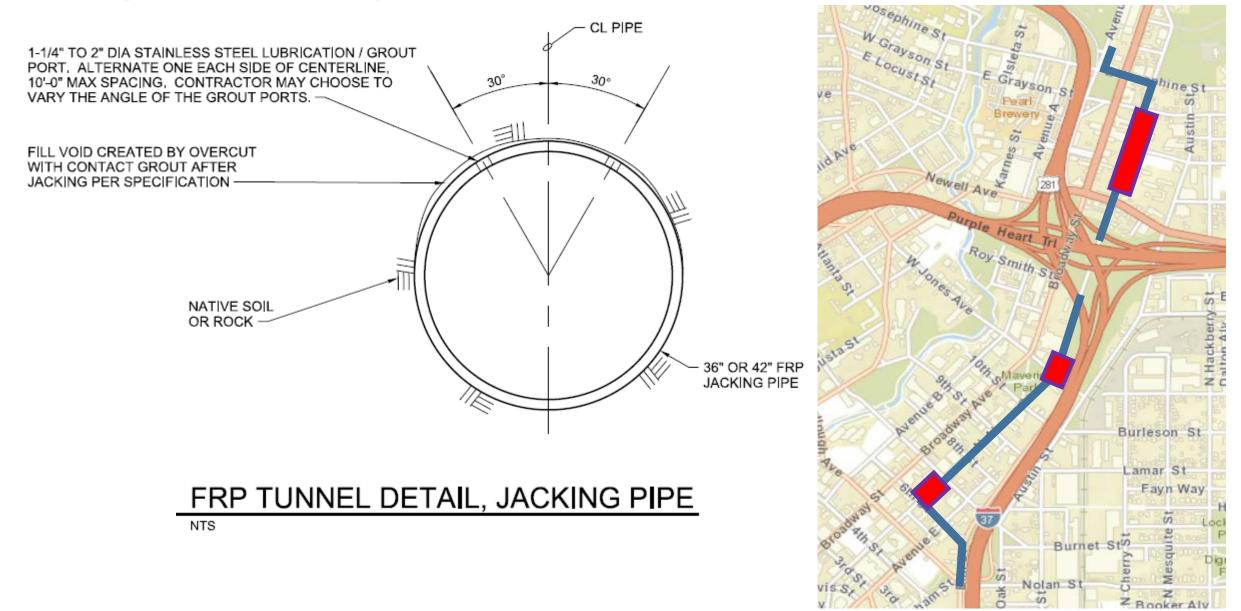
A histogram of collected Unconfined Compressive Strength (UCS) data is presented below in Figure 1. The maximum reported UCS of the lean and fat clay (CL and CH) is 11 tons per square foot. Contractor shall anticipate a maximum value of 14 tsf (a 25-percent increase of the reported value, based on measured strengths of clay shales at the site).



# Project Description: Tunneling, Cont.

- Minimum experience required
- Tunneling Work Plan to be submitted
- Installation of settlement instrumentation

# Project Description: Tunnel - New Interceptor



# **Project Description: Tunnel - New Interceptor**

e S S

-

ZÓ

**Burleson St** 

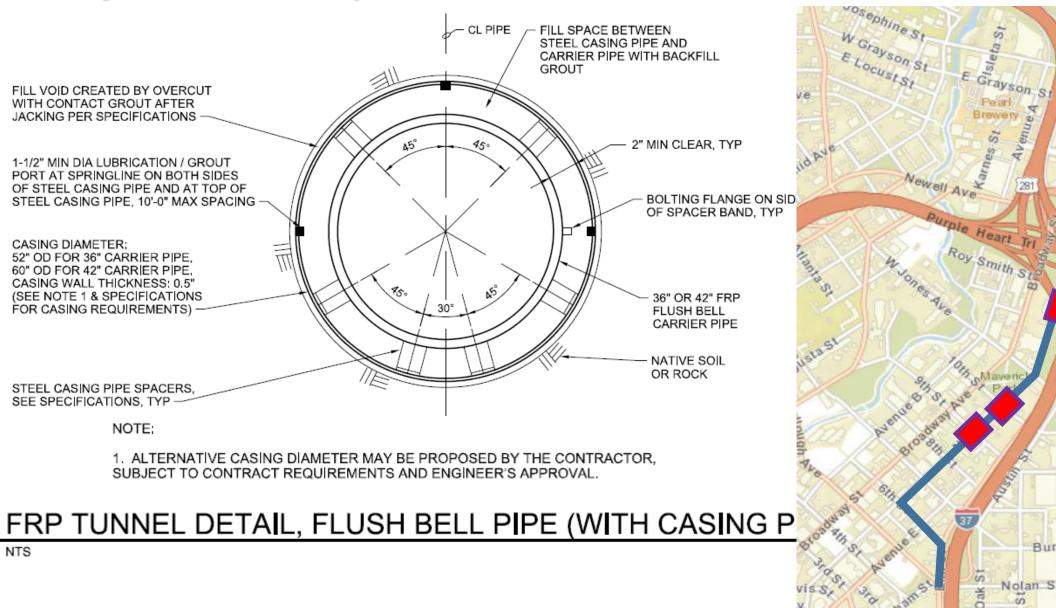
Lamar St Fayn Way

Z Booker Alv

Burnet Sto

S

A.

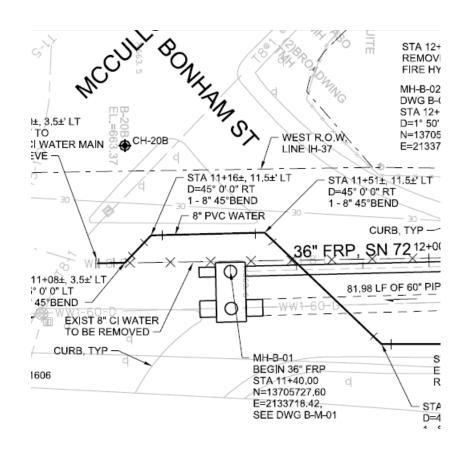


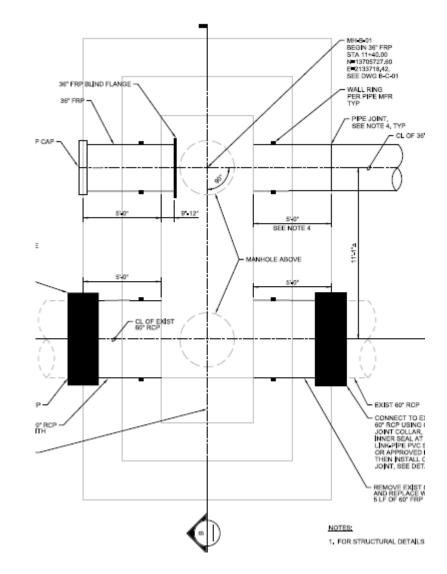
- Terminus structure at Elm St.
- Josephine EQ structure
- Casa Blanca flow splitting structure
- Modifications to MH 101 on Avenue B



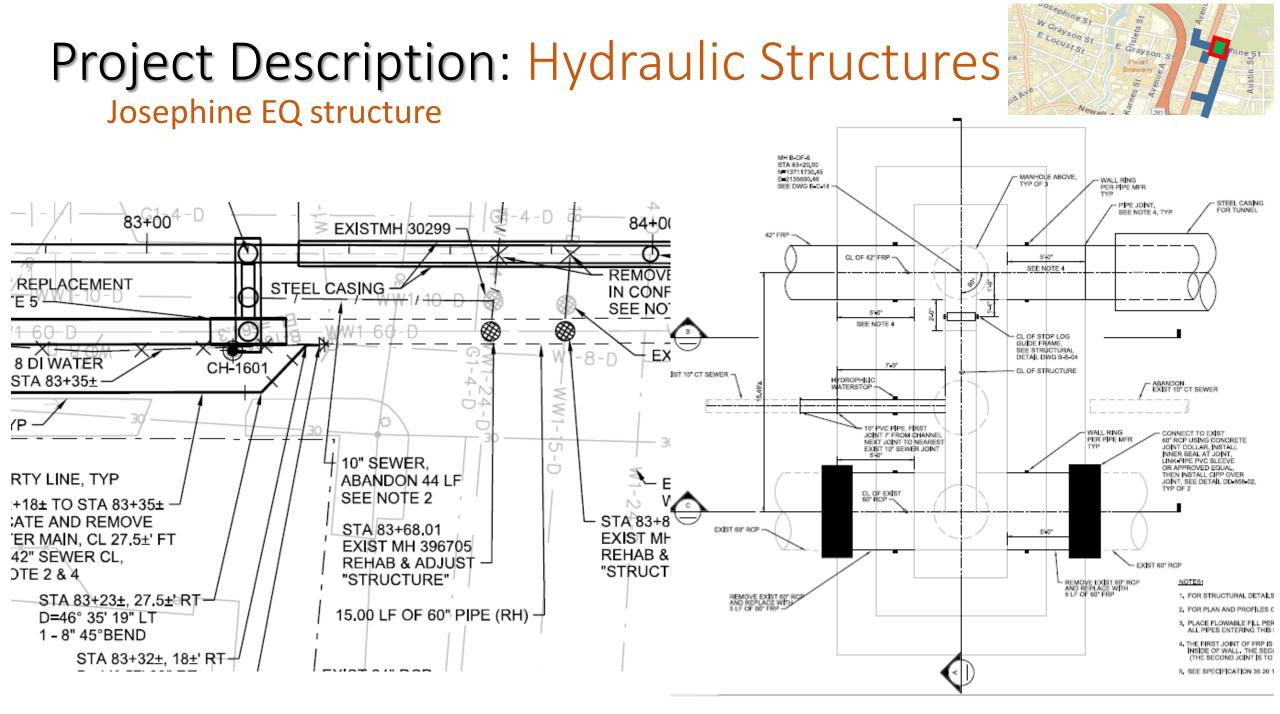
# **NOTE: View animations**

#### Terminus on Elm St.

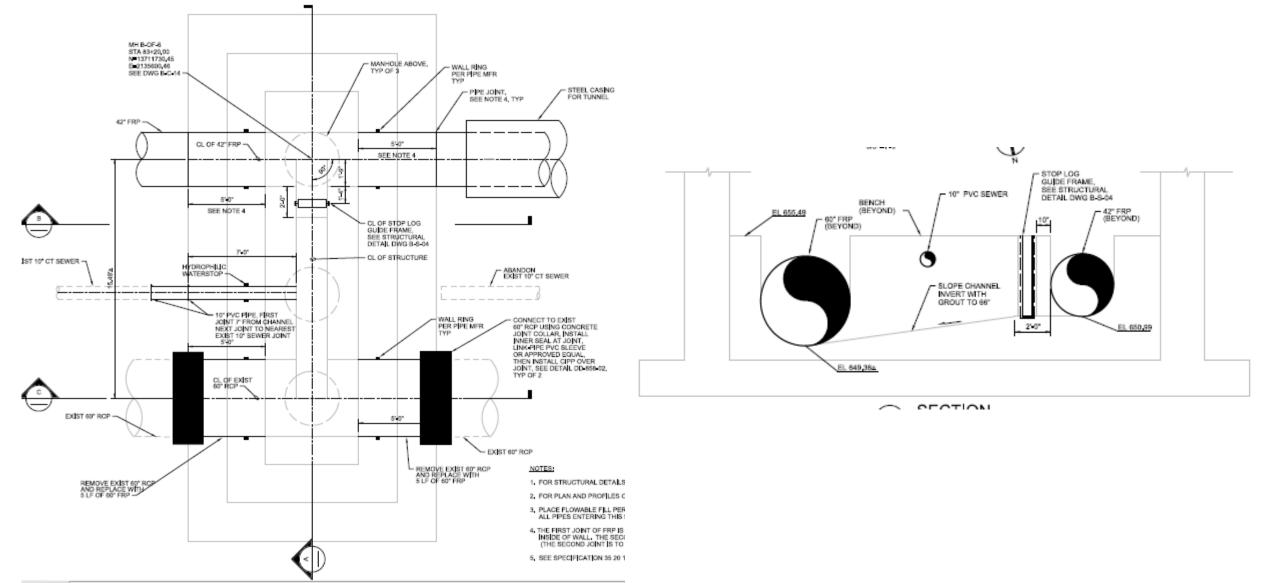




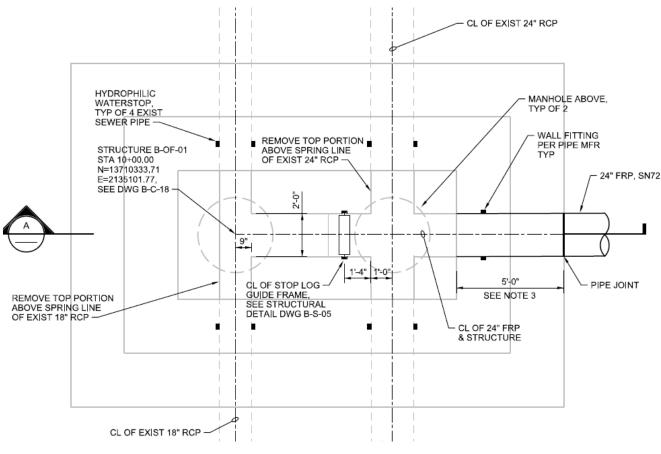




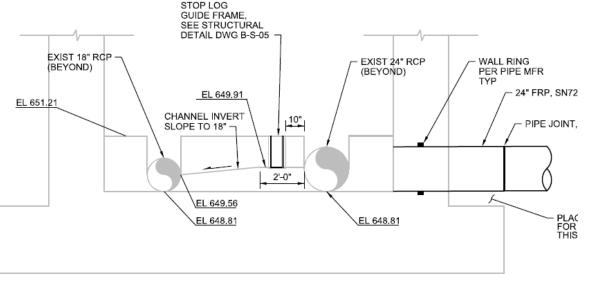
#### Josephine EQ structure

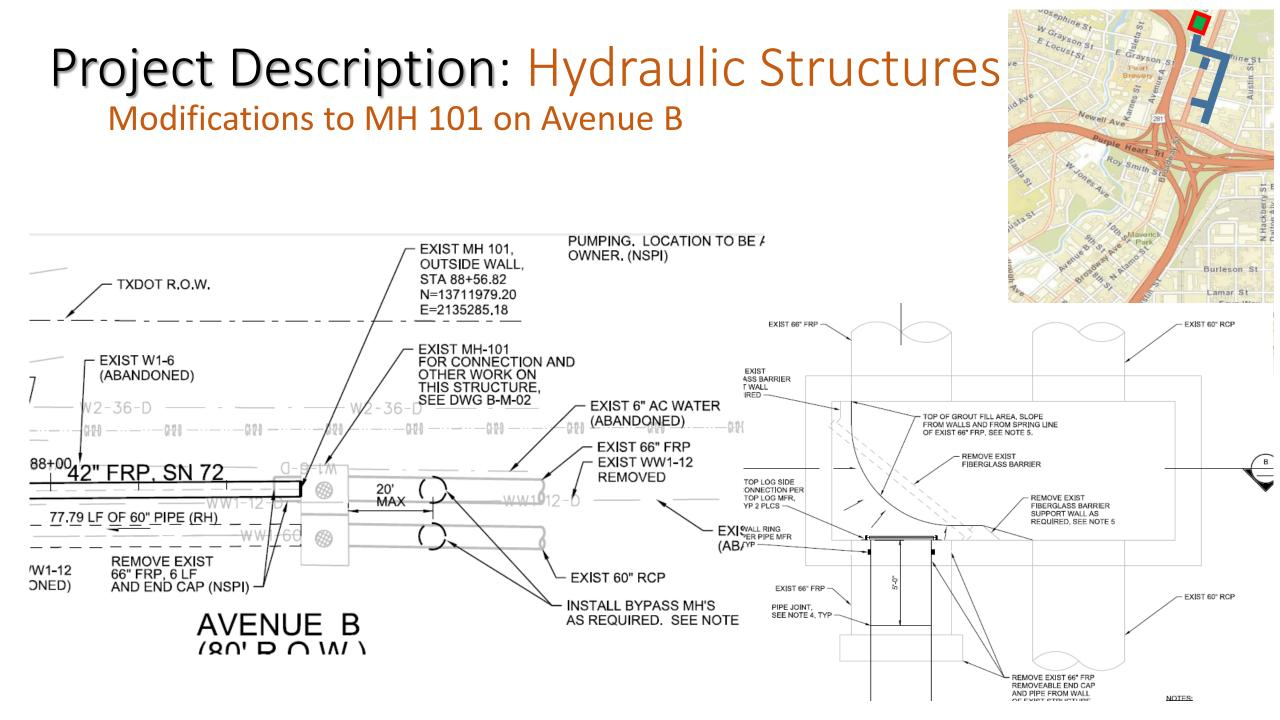


#### Casa Blanca flow splitting structure (Pre-Fab Polymer Concrete)









# Project Description: Existing Utility Relocations

- Approximately 2,500 linear feet of relocated 8-inch water mains per Spec. Item 812
- Approximately 1,000 linear feet of relocated 10-inch, 18-inch, and 24inch **sewer lines** per Spec. Item 848 and Special Provision.
- Approximately 1,000 linear feet of remove and replace COSA storm sewer pipe (24-inch and under) and manholes
- Allowance for potential CPS Energy relocations

# Project Description: Bypass Pumping

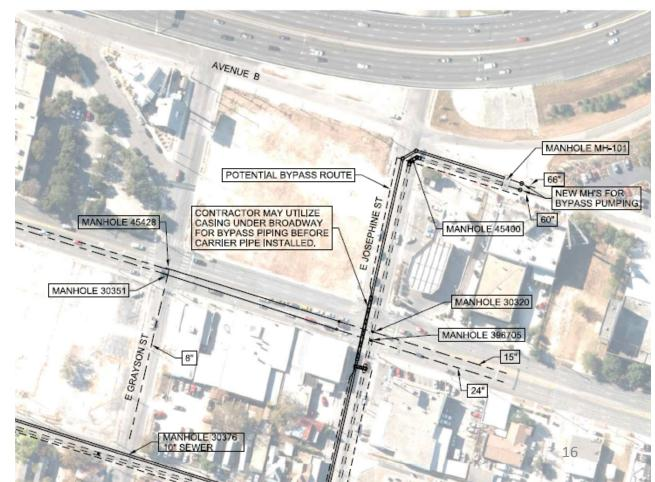
Bypass pumping per SAWS Specification Item 864 S1 and S2 ASS AND PHASING PLAN TO SAWS FOR COMMENCEMENT OF THE CONSTRUCTION.

LL BE IN ACCORDANCE WITH GUIDELINES CONTRACTOR SHALL IDENTIFY AND TRAIN PILLAGE PREVENTION AND CONTROL, MENT AND EDUCATE EMPLOYEES IN ADVANCE RONMENT INCLUDING WHAT TO DO WHEN IW TO WORK SAFELY AROUND RAW

E WITH ALL RESPONSIBLE REGULATORY QUIRED PERMITS NECESSARY FOR THE SHALL OBTAIN ALL NECESSARY DISCHARGE ASEMENTS FROM GOVERNING AUTHORITIES. SAWS THE HARD COPIES OF THE OBTAINED S OBTAINED ARE REQUIRED TO BE LOCATED S, CONTRACTOR SHALL NOTIFY SAWS TWO BYPASS PUMPING, REFER TO THE GENERAL RACT DOCUMENTS FOR CONTACT INFORMATION.

AVE DW FLOW MAX DW FLOW PEAK WW FLOW MH # (MGD) (MGD) (MGD) 45400 12.24 19.44 55.008 12.528 30212 19.872 47.52 12.528 46.8 30356 19.872 30376 UNKOWN UNKOWN UNKOWN 30379 0.09 0.16 3.45 45428 0 0 3.14 0 0.08 30351 4

OW WERE PROVIDED BY SAWS MASTER

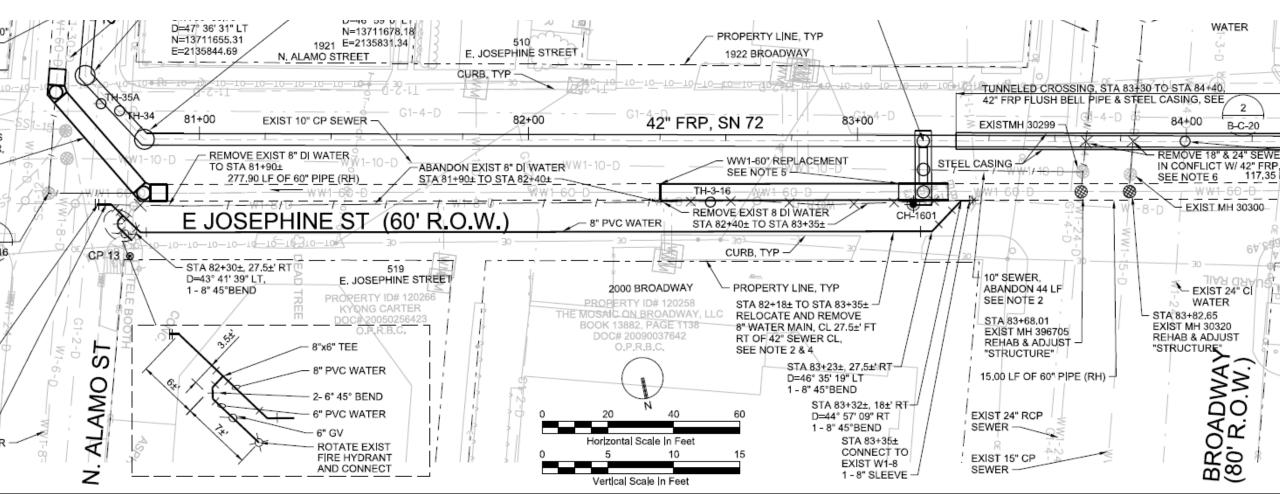


# Project Description: Restraining of Existing RWL

• 36-inch CSC (AWWA C303)



# Project Description: Potentially Replacing a Section of 60-inch RCP

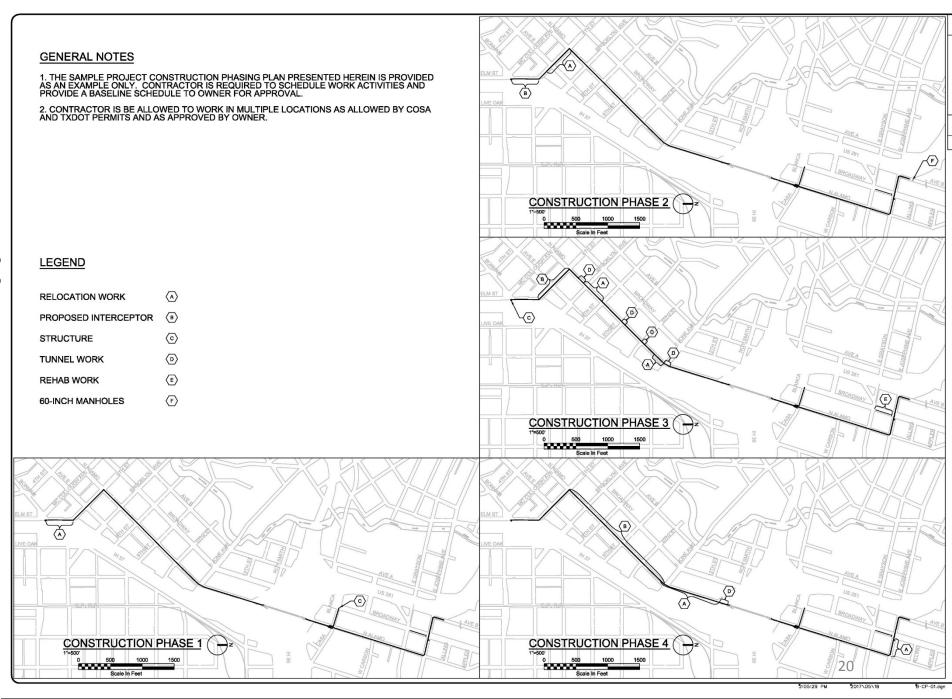


# Project Description: Schedule

- Consent Decree Requirement
- 450 Calendar Days
- No Construction Activities in April



### Project Description: Construction Phasing



### Project Description: Construction Phasing



### Project Description: Construction Phasing





SAWS reserves right to ask bidders to submit their questions in writing.